The Corporation of the Town of Aurora

By-law Number 6271-20

Being a By-law to establish ward boundaries for the Town of Aurora.

Whereas Section 222 of the *Municipal Act*, 2001, S.O. 2001, c. 25, as amended, provides that a municipality is authorized to divide or re-divide the municipality into wards or to dissolve the existing wards;

And whereas at its Council Meeting held on June 23, 2020, the Municipal Council of The Corporation of the Town of Aurora passed a motion to establish a six (6) ward electoral system;

Now therefore the Council of The Corporation of the Town of Aurora hereby enacts as follows:

- 1. The number of wards in the Town of Aurora is set at six (6) and shall be divided as described in Schedule "A" which is attached and forms part of this by-law.
- 2. Effective for the 2022 municipal election, each ward shall be represented by one (1) Municipal Councillor elected within the ward boundary as described in Schedule "A", and the one (1) Municipal Councillor shall be the one (1) Councillor candidate with the highest number of votes within each ward boundary.
- 3. The Office of Mayor shall be elected by general vote.

Enacted by Town of Aurora Council this 14th day of July, 2020.

Tom Mrakas, Mayor

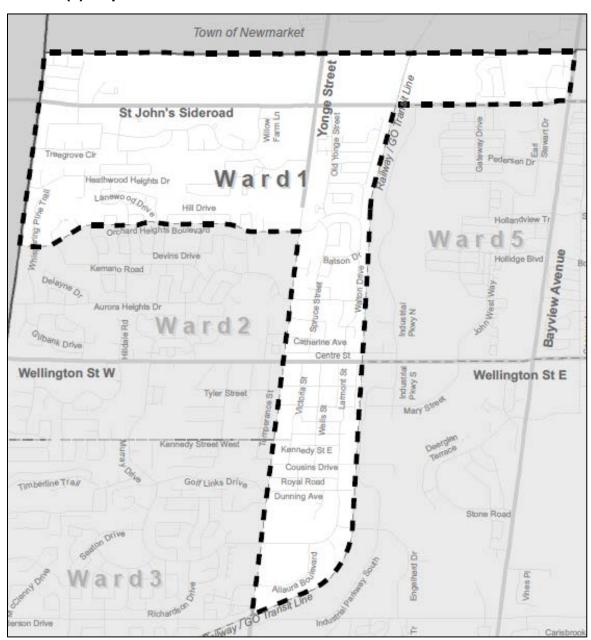
Michael de Rond, Town Clerk

Schedule "A" - Description and Maps of Wards

Ward One (1) Description

Beginning in the northwest corner of the Town of Aurora; Thence easterly along the northerly limit of the Town of Aurora to the centre line of Bayview Avenue; Thence southerly along the centre line of Bayview Avenue to the centre line of St. John's Sideroad; Thence westerly along the centre line of St. John's Sideroad to the centre line of the railway tracks; Thence southerly along the centre line of the railway tracks to the intersection of the railway tracks and the centre line of Yonge Street; Thence northerly along the centre line of Yonge Street to the centre line of Orchard Heights Boulevard; Thence westerly along the centre line of Orchard Heights Boulevard to the westerly limit of the Town of Aurora; Thence northerly on the Town of Aurora westerly limit to the point of beginning.

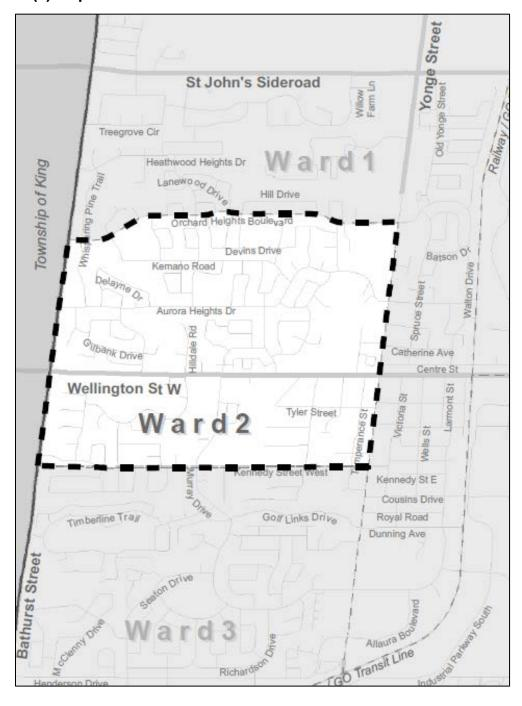
Ward One (1) Map



Ward Two (2) Description

Beginning at the intersection of the Town of Aurora westerly limit and the centre line of Orchard Heights Boulevard; Thence easterly along the centre line of Orchard Heights Boulevard to the centre line of Yonge Street; Thence southerly along the centre line of Yonge Street to the centre line of Kennedy Street West; Thence westerly along the centre line of Kennedy Street West to the westerly limit of the Town of Aurora; Thence northerly along the westerly limit of the Town of Aurora to the point of beginning.

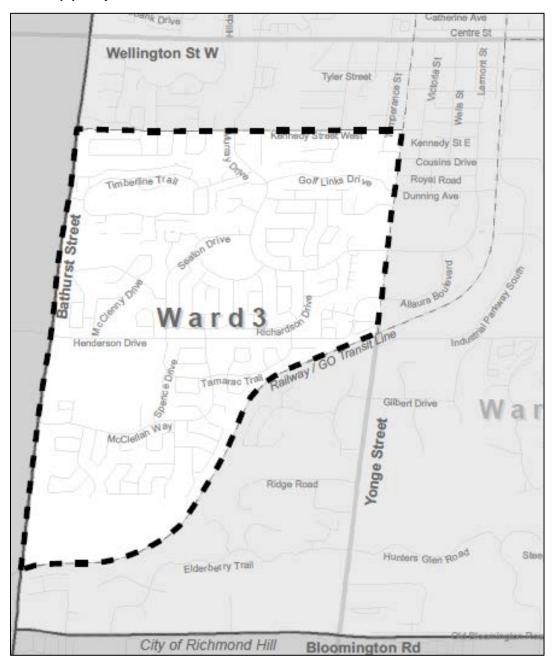
Ward Two (2) Map



Ward Three (3) Description

Beginning at the intersection of the Town of Aurora westerly limit and the centre line of Kennedy Street West; Thence easterly along the centre line of Kennedy Street West to the centre line of Yonge Street; Thence southerly along the centre line of Yonge Street to the centre line of the intersection of the railway tracks and Yonge Street; Thence southwesterly along the centre line of the railway tracks to the westerly limit of the Town of Aurora; Thence northerly along the westerly limit of the Town of Aurora to the point of beginning.

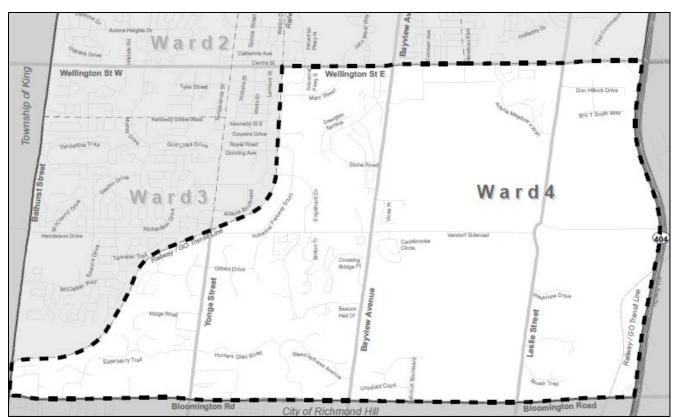
Ward Three (3) Map



Ward Four (4) Description

Beginning in the southwest corner of the Town of Aurora; Thence northerly along the westerly limit of the Town of Aurora to the centre line of the railway tracks; Thence northeasterly along the centre line of the railway tracks to the intersection of the railway tracks and the centre line of Wellington Street; Thence easterly along the centre line of Wellington Street East to the easterly limit of the Town of Aurora; Thence southerly along the easterly limit of the Town of Aurora to the southerly limit of the Town of Aurora; Thence westerly along the southerly limit of the Town of Aurora to the point of beginning.

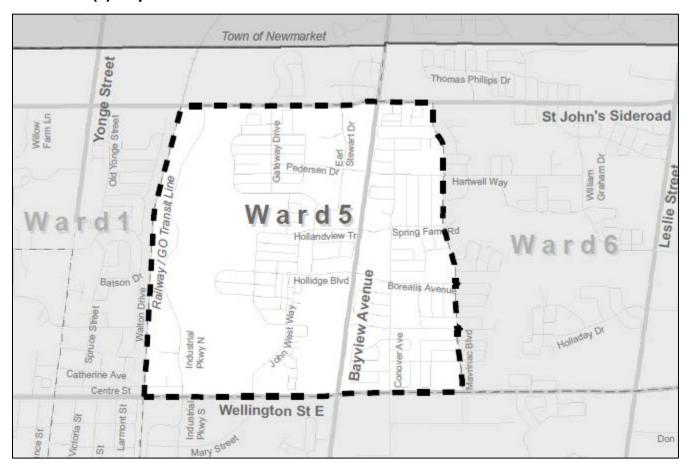
Ward Four (4) Map



Ward Five (5) Description

Beginning at the intersection of the centre line of the railway tracks and the centre line of St. John's Sideroad; Thence easterly along the centre line of St. John's Sideroad to the centre line of Mavrinac Boulevard; Thence southerly along the centre line of Mavrinac Boulevard to the centre line of Wellington Street East; Thence westerly along the centre line of Wellington Street East to the centre line of the railway tracks; Thence northerly along the centre line of the railway tracks to the point of beginning.

Ward Five (5) Map



Ward Six (6) Description

Beginning in the northeast corner of the Town of Aurora; Thence southerly along the easterly limit of the Town of Aurora to the centre line of Wellington Street East; Thence westerly along the centre line of Wellington Street East to the centre line of Mavrinac Boulevard; Thence northerly along the centre line of Mavrinac Boulevard to the centre line of St. John's Sideroad; Thence westerly along the centre line of St. John's Sideroad to the centre line of Bayview Avenue; Thence northerly along the centre line of Bayview Avenue to the northerly limit of the Town of Aurora; Thence easterly along the northerly limit of the Town of Aurora to the point of beginning.

Ward Six (6) Map

